

Mapping the Local Area Unemployment Statistics (LAUS)

Year-to-Year Change	
Current month compared to same month one year ago	
Employment Change by County	1
Employment Percent Change by County	2
Employment Change by Economic Growth Region	3
Unemployment Rate Change	4

About LAUS

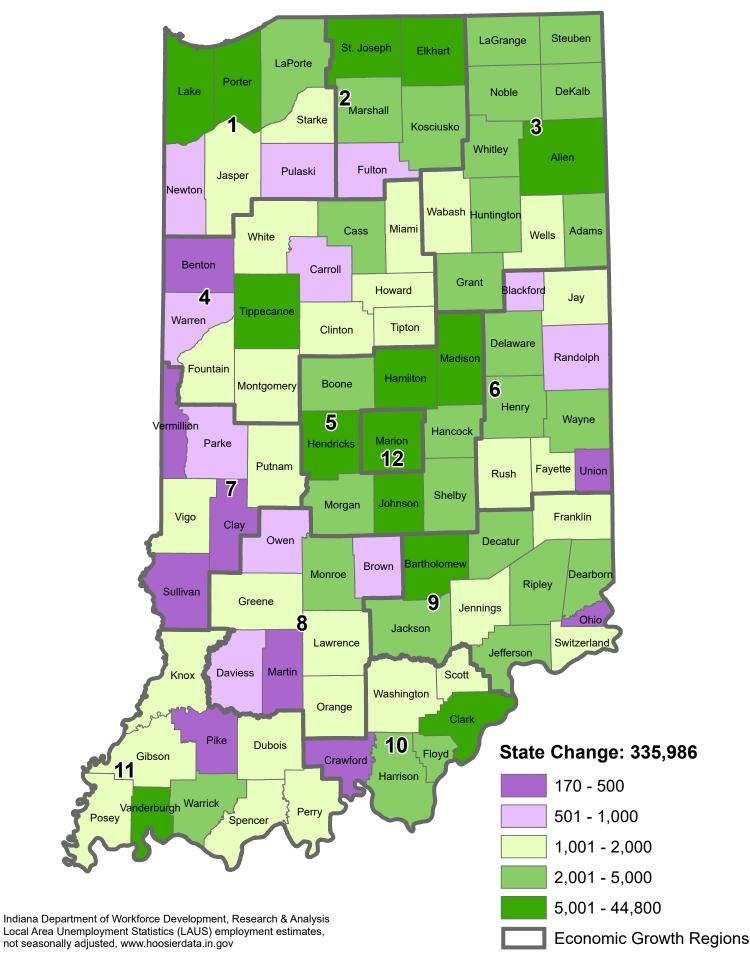
The Local Area Unemployment Statistics (LAUS) program is a federal-state cooperative effort that produces monthly estimates of employment and unemployment. The estimates are based on the resident, civilian labor force in Indiana, which excludes people in institutions and in the armed forces. The most recent month of data displayed in these maps is preliminary data.

The U.S. Bureau of Labor Statistics (BLS) of the U.S. Department of Labor is responsible for the concepts, definitions, technical procedures, validation, and publication of the estimates that state employment security agencies prepare under agreement with BLS. For more information, visit www.bls.gov/lau/laufaq.htm.

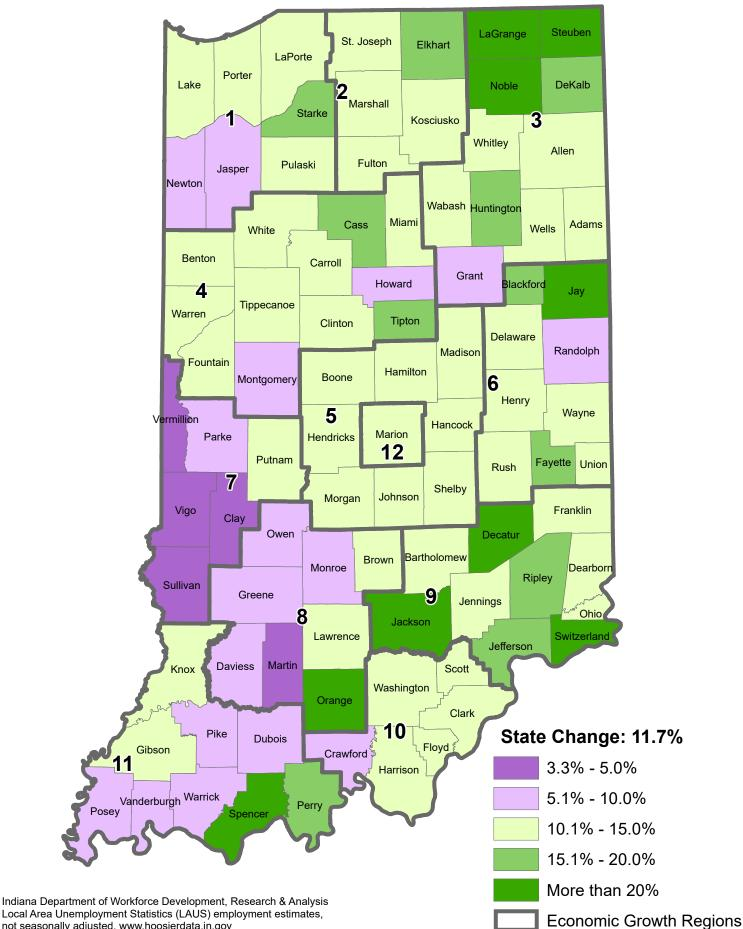
Map Source: Indiana Department of Workforce Development and U.S. Bureau of Labor Statistics; maps produced by the Indiana Business Research Center at Indiana University.

For more information, please email Imidata@dwd.in.gov.

Employment Change in Indiana May 2020 to May 2021

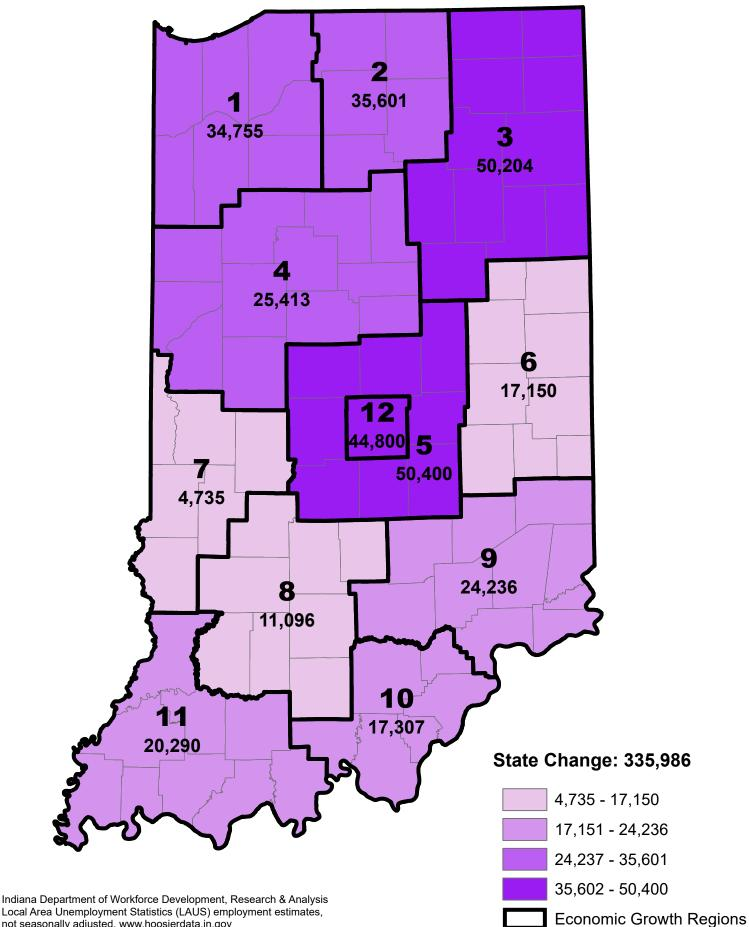


Employment Percent Change in Indiana May 2020 to May 2021



not seasonally adjusted, www.hoosierdata.in.gov

Employment Change per Economic Growth Region May 2020 to May 2021



not seasonally adjusted, www.hoosierdata.in.gov

Unemployment Rate Change in Indiana May 2020 to May 2021

